Public Document Pack Winchester City Council

Meeting North Whiteley Development Forum

Date and Time Monday, 11th December, 2023 at 6.00 pm.

Venue Virtual via Microsoft Teams and streamed live on YouTube at

www.youtube.com/winchestercc

SUPPLEMENTARY AGENDA

The attached document, relating to the agenda item below was not available at the time the agenda was published.

Agenda Item.

9. Developer and Implementation Officer Update including an update regarding Bus Services, Nursery School Provision and Care Home. (Verbal Update from the Associate Director – Project Management, Tetra Tech and the North Whiteley Implementation Officer, Winchester City Council) (Pages 3 - 18)

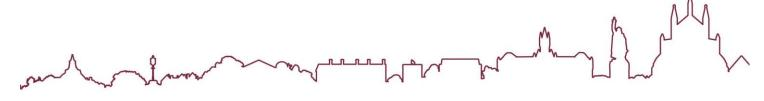
City Offices Colebrook Street Winchester SO23 9LJ Laura Taylor Chief Executive

All of the Council's publicly available agendas, reports and minutes are available to view and download from the Council's <u>Website</u> and are also open to inspection at the offices of the council. As part of our drive to minimise our use of paper we do not provide paper copies of the full agenda pack at meetings. We do however, provide a number of copies of the agenda front sheet at the meeting which contains the QR Code opposite. Scanning this code enables members of the public to easily access all of the meeting papers on their own electronic device. Please hold your device's camera or QR code App over the QR Code so that it's clearly visible within your screen and you will be redirected to the agenda pack.



04 January 2024

Agenda Contact: Matthew Watson, Democratic Services Officer mwatson@winchester.gov.uk 01962 848 317









North Whiteley Development

BRIEFING NOTE

North Whiteley Forum

Meeting 11th December 2023





Station Hill Botley Road Junction Northern Access Junction (NAJ) Western Access Junction (WAJ) Curbridge Extension of Whiteley Way Extension of Bluebell Way Whiteley Town Centre Marjoram Way Parkway North Parkway South M27 Junction 9 A27 Proposed Highway Improvements Secondary School Primary School

Overview - Highways

- Development Highways & Whiteley Way R3 to R2 delivered by the North Whiteley Consortium
- M27 / R1 Parkway South Works Complete

North Whiteley Development – North Whiteley Forum

BRIEFING NOTE - Meeting 11 Dec 2023





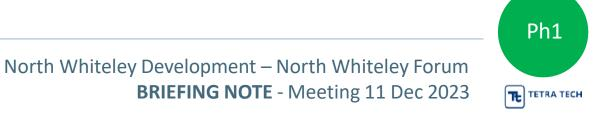


Phase 1 Bluebell Way

- Highway Opened to the Public 12th Feb 2021.
- Phase 1 Bus Service commenced 9th Jan 2023
- Southern Local Centre:
 - Contract close to agreement.
 - Prospective Developer in conversation with WCC Planning
- Allotment 1 and Play Area 2 complete but await legal transfer

North Whiteley Package 1 - Bluebell Way November 2020 North Whiteley Consortium








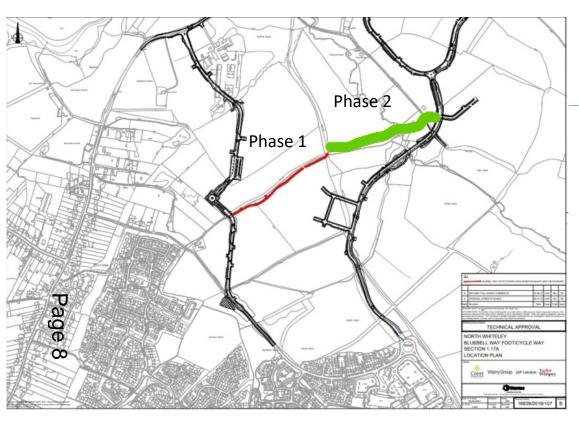


Phase 1 Bluebell Way: (Nov 2023)

Ph1



Phase 1 Bluebell Way Central (Nov 2023)



Strategic Cycleway: Footpath 9

- Phase 1 Revised Planning Permission granted
- Phase 1 S278 Legal Agreement agreed in principle but still not completed:
 - Equestrian Visibility issue to resolve
 - Works cannot legally start
- Phase 1 Footpath Diversion application approved
- Phase 1 Construction: Delayed again (Spring 2024)
- Phase 2 Design underway –Planning application
 Spring 2023








0 Sawpit Watercl (R3) Whiteley opse Farm Roundabout Copse Whiteley Town Centre Page Marjoram Way Whiteley (R1a) Parkway North Proposed Highway Improvements

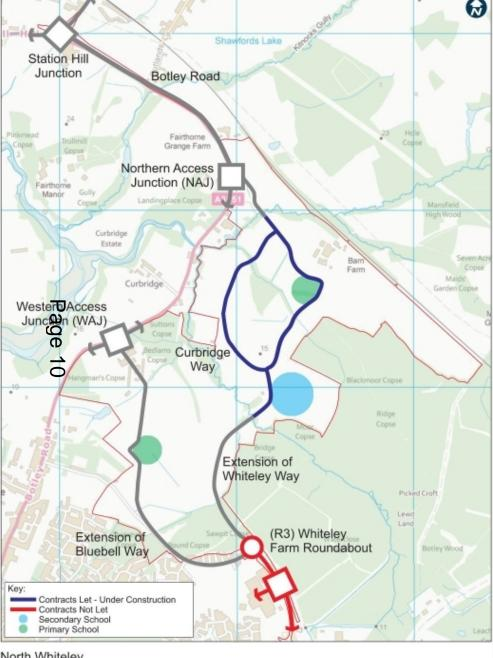
Phase 2 - Off Site Whiteley Way

- s278 legal agreements completed June 2022
- Works let January 2023 (planning purposes).
- Permit to Work processes complete subject to start date: March 2024
- Target Works Completion: Late 2025







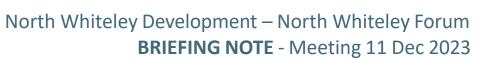


Phase 3 - Station Hill - Whiteley Way / Curbridge Way to Whiteley Way

- Northern Access Junction to Whiteley via Whiteley
 & Curbridge Way opened to through traffic 14 Sept 2023.
- Note that these roads run through Development areas under construction.
 - 20mph speed limit applied
 - Double Yellow Lines installed Sawpit Copse
 - Speed Humps (Sawpit Copse) to be installed early 2023.

North Whiteley
Packages 4/5 Whiteley/ Curbridge Way
November 2022
North Whiteley Consortium









Whiteley Way (East) (Nov 2023)



Whiteley/Curbridge Way - Nov 2023



Curbridge Way - Nov 2023

Housing Delivery (@ 4th December 2023)

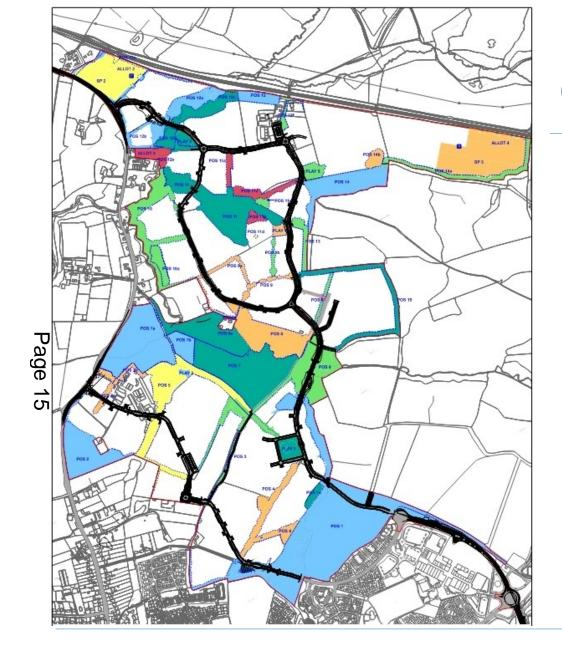
Detailed Planning Permission granted for 3,102 Houses (87% of total)

1,983 Houses started

Of which 1,345 Houses Construction Mortgage Lending CML ready

Of which **1,326 Houses occupied**





Open Space – Delivery Update


- Allotment 1 complete
- LEAP 2 (POS 5) & LEAP 3 (POS 12) completed
- LEAP 1: Play Equipment installed,
 - Landscaping Winter 2023
 - Require s278 Legal Agreement for central path
- Land Transfer Processes underway but very slow.
- Landscape works let for Winter 2023
 - Area Group 1 POS 1, 2, 7A, 7B
 - Area Group 2 POS 1A, 7, 8A, 15
 - Highways (BB Way & Whiteley Way South)

Open Space – Delivery Update



- LEAP 1 will be complete
 Autumn 2023
- Land Transfer Processes underway.
- Landscape works underway for Winter 2023
 - Area Group 1 POS 1, 2, 7A,
 7B
 - Area Group 2 POS 1A, 7, 8A, 15
 - Highways (BB Way & Whiteley Way South)







Bus Service

- Service 28/28 A started on 9th January 2023.
 - Extends until 31 March 2024
- Potential Viability issue:
 - Average 3 passengers per journey at peak (Nov 2023)
- Phase 2 Bus Service Tendered.
 - Various timetable scenarios & Route variations being considered

This page is intentionally left blank